BIG BELGUIDE

AND TEXAS MOUNTAINS


MEDIA KIT '22-'23

Published since 1984

2021 COVER



1992 COVER



2000 COVER



Facts & FIGURES




Courtesy of Texas Historic Commission

he Big Bend and Texas Mountains Travel Guide is a regional travel publication covering a wide range of far West Texas including: the remarkable Big Bend National Park; one of state's largest cities (El Paso); the eclectic Marfa; the border town of Presidio; and everywhere in between. The longevity of the publication — produced since 1984 — is a testament to its value for the traveler, but also demonstrates the effectiveness of the Guide for advertisers who need to reach these potential customers. With 85,000+ copies of this annual publication distributed, the information contained within is read, studied and acted on throughout the year.

TARGET AUDIENCE

The Big Bend and Texas Mountains Travel Guide is the best resource for anyone traveling in far West Texas. Whether travelers are just passing through on I-10 and need to find a place to spend the night, or a local resident looking to make a weekend trip within the region, or a family that has come from a country on the other side of the globe for an extended stay, the Big Bend and Texas Mountains Travel Guide is one of the most important things they can carry with them.



SCHEDULE

 $1\ issue\ a\ year\ --\ released\ in\ Sept./Oct.$

PUBLISHER

Ramser Media Stewart Ramser — 432-538-7034

PRICE

FREE!

ISSUE SIZE & QUALITY

80+ pages 8.375" x 10.875" Glossy, full-color

DISTRIBUTION

Copies — 85,000+

Distributed to more than 150 locations statewide (see next page)

Free version available on the Internet

Distribution

THE BIG BEND & TEXAS MOUNTAINS TRAVEL GUIDE

is one of the largest regional publications in Texas and is distributed to more than 150 locations statewide. This is just a partial list.

Alpine

Alpine Visitor Center
Antelope Lodge
Cedar Coffee
Front Street Books
Hampton Inn
Holland Hotel
Holiday Inn Express
Maverick Inn
Museum of the Big Bend
Quality Inn
Quarter Circle 7
Railroad Blues
Sierra La Rana
Triangle Service Station

Amarillo

TXDoT Travel Information Center - Amarillo

Anthony

 $TXDoT\ Travel\ Information\ Center\ -\ Anthony$

Austin

State Capitol Visitor Center

Balmorhea

Balmorhea State Park Balmorhea Visitor Information Center I-10 Fina Station

Big Bend National Park

Chisos Mountain Lodge Rio Grande Village

Beaumont

Ben J. Rogers Visitor Center

Denison

TXDoT Travel Information Center - Denison

El Paso

El Paso Convention & Visitors Bureau El Paso Airport TXDoT Travel Information Center - Anthony

Fort Davis

Fort Davis Chamber of Commerce Fort Davis State Park Indian Lodge Hotel Gift Shop King Land & Water McDonald Observatory Porters Grocery Prude Ranch Stone Village Motel

Davis Mountains State Park

Fort Stockton

Annie Riggs Memorial Meseum Fort Stockton Visitor Center Tasting Room at the Gray Mule Saloon - Coming soon!

Fredericksburg

 $Fredericks burg\ Visitor\ Center$

Gainesville

TXDoT Travel Information Center - Gainesville

Harlingen

TXDoT Travel Information Center - Harlingen

Lajitas

Barton Warnock Visitor Center Lajitas Golf Resort & Spa Lajitas Trading Post Longhorn Ranch Motel

Langtry

 $TXDoT\ Travel\ Information\ Center\ -\ Langtry$

Laredo

TXDoT Travel Information Center - Laredo

Marathon

Brewster County Tourism Information Center (roadside literature display) Eve's Garden Gage Hotel Marathon Motel

Marfa

Frama/Tumbleweed Laundry Hotel Paisano Marfa Chamber of Commerce Marfa Tourism Office at the USO Building Planet Marfa

Midland

Midland Convention & Visitors Bureau Midland/Odessa Airport

Odessa

Odessa Convention & Visitors Bureau Midland/Odessa Airport

Orange

TXDoT Travel Information Center - Orange

Ozona

Ozona Visitor Center

Presidio

Big Bend Ranch State Park Visitors Center Fort Leaton Historical Site Visitors Center Presidio City Hall

San Antonio

San Antonio Visitor Center (Riverwalk)

Terlingua

Big Bend Motor Inn Big Bend Resort & Adventures Terlingua Ranch Lobby Terlingua Trading Company Terlingua Ghosttown Cafe

Texarkana

TXDoT Travel Information Center - Texarkana

Toyavale

Balmorhea State Park Toyahvale Desert Oasis

Van Horn

Van Horn Convention & Visitors Bureau

Waskom

TXDoT Travel Information Center - Waskom

Wichita Falls

TXDoT Travel Information Center - Wichita Falls

PAGE 3

Inside the GUIDE



INCLUDED INSIDE

The popular Big Bend and Texas Mountains Travel Guide is a treasure trove of information about far West Texas. The region (and thus the Guide which covers it) is vast and diverse. One of the main stars of this Guide is obviously Big Bend National Park, but also featured are other state parks in the region. And, speaking of stars, you can find out more in the Guide about the world renowned McDonald Observatory and dozens of other regional attractions.

NATIONAL & STATE PARK INFORMATION

• CITY-BY-CITY GUIDES

Event listings Shopping & services

Attractions Lodging

Dining options RV & camping Regional map Art & galleries

• FEATURES

Informative features which will interest the far West Texas traveler. In the last few editions those features included: driving in the Big Bend, photography, dark skies, wildlife and Boquillas.

ADVERTISERS IN THE 2021 GUIDE INCLUDED:

Alpine Artwalk

Alpine Auto Rental

Alpine Cowboys Pro Baseball Team

Big Bend Regional Medical Center

Big Bend Telephone

Brick Vault Brewery & Barbecue

Caverns of Sonora

Chateau Wright

City of Alpine

City of Del Rio

City of El Paso

City of Fort Stockton

City of Marfa

City of Monahans

City of Ozona

City of Presidio

Fort Davis Chamber of Commerce

Fort Davis Drugstore

Fort Davis Inn

Gage Hotel

Hampton Inn

Holiday Inn Express

Holland Hotel/The Maverick Inn

Hotel Limpia

Hotel Paisano

King Land & Water

Lajitas Golf Resort & Spa

McDonald Observatory

Mountain View Properties

Museum of the Big Bend

Odessa Convention & Visitors Bureau

Out West Feed & Supply

Plaine

Quarter Circle 7

Rio Bravo Ranch

Sierra La Rana

Stable Performance Cars

Stone Village Tourist Camp

Texas Mountain Trail

Toyahvale

Transpecos Bank

Van Horn Convention & Visitors Bureau

Visit Big Bend and

Viva Big Bend

Don't miss out on the 2022 Guide!

About Us



Ramser Media

The Big Bend and Texas Mountains Travel Guide is published by Ramser Media. Ramser Media started in 2002 and their projects have included: Texas Music magazine (sold in 2017) and Horns Illustrated magazine (sold in 2011). In addition the staff at Ramser Media have been involved with many other projects over the years including producing the Lone Star Bash at the Brewery in San Antonio, producing the Downtown Live concert series in Austin, publishing the 35-year anniversary book for Billy Bob's Texas in Fort Worth and a book for the Texas Museum of Fiber Arts and publishing festival programs for Austin City Limits Music Festival

and Lollapalooza (in Chicago).

Stewart Ramser is founder and publisher of Ramser Media. He is responsible for launching Viva Big Bend in 2012 - a multi-day music festival in Marfa, Alpine, Fort Davis, Terlingua and Marathon. In addition, he served as the City of Alpine tourism director from 2012 to 2017. He is the current president of Open Sky Media (Austin Monthly, San Antonio Magazine, Austin Home and more). This will be the 10th year that Ramser Media is producing the Guide. Ramser Media publishes the annual guide based on an agreement in place with the Texas Mountain Trail (more information below).

Texas Mountain Trail

As a non-profit organization, the Texas Mountain Trail region supports and encourages heritage travel to far West Texas. They work with parks, museums and historic sites to help them get ready for the traveler. The best trails, adventures, exhibits and special events in the Big Bend, the Davis Mountains, Guadalupe Mountains and the historic city of El Paso can be found on the Texas Mountain Trail

website, www.texasmountaintrail.com and on the daily photo blog at: www.texasmountaintrail.blogspot.com. And they're part of a network of ten Texas Heritage Trails regions, so adventures across the state can be connected.



Please note although the Big Bend & Texas Mountains Travel Guide is published through a partnership with the Texas Mountain Trail (TMT), the Guide's geographic scope extends beyond the area covered by the TMT.



2022/23 BIG BEND & TEXAS MOUNTAINS TRAVEL GUIDE

SPACE RESERVATION CONTACT

Stewart Ramser/Ramser Media 432-538-7034, stewart@ramsermedia.com

BILLING INFORMATION		452-556-7054, stewart@ramsermedia.com
Business Name:	Contact Name	
Billing Address:		
Phone Number:	Web Address:	
Fax Number:	E-mail Address:	
TOTAL ADVERTISING COST		
Display Advertising (\$750 –\$5500) See next page for o	options.	\$
Text-only directory listings: Receive one free listing with purchase of a display ad. Or purchase an individual listing for \$100. Each additional listing is \$75.		\$
UPGRADE: Logo or Photo (approx. 1"x1") next to text one logo or photo. This is an upgrade with the purchase may upgrade the free listing received with the display ad	of a text listing, or you	\$
UPGRADE: Numbered on the map: Add \$100 per number the city map (if there is a city map). This is an upgrade we text listing, or you may upgrade the free listing received to	rith the purchase of a	\$
TERMS & CONDITIONS The order form is a non-cancelable contract. Display Ads: Ad design is Contact Stewart Ramser at stewart@ramsermedia.com with the informa entitled to one free directory listing. You do not have to purchase a display state of the contract of the contr	tion for your one free directory	listing. Directory Listings: All display advertisers are
Signed:	Da	ate:
DACE 6		

Specs and RATES

2022 DEADLINES

Reservation Digital Art Due Street Date

August 1 August 19 Sept. 19

DISPLAY ADVERTISING*

All display ads receive a free text-only directory listing and designation on a community map, as specified in the insertion order.

RATE CARD (ALL RATES ARE NET)	SIZE	COLOR
Back Cover	7.375w x 9.875" *	\$5,500
Inside Front/Back Covers, Pages 1,3,5,7,9,11	7.375w x 9.875" *	\$4,000
Full Page	7.375w x 9.875" *	\$3,100
2/3 Page	4.875w x 9.875"	\$2,750
1/2 Page Horizontal	7.375w x 4.875"	\$2,250
1/2 Page Vertical	4.875w x 7.125"	\$2,250
1/3 Page Horizontal	4.875w x 4.875"	\$1,500
1/3 Page Vertical	2.375w x 9.875"	\$1,500
1/6 Page Horizontal	4.875w x 2.625"	\$750
1/6 Page Vertical	2.375w x 4.875"	\$750

CO-OP DISCOUNT

6 businesses share a full-page ad at \$500 a piece and get a free text directory listing for each business!

*Advertising rates DO NOT include ad design. If you need assistance preparing your ad, please contact Stewart Ramser at stewart@ramsermedia.com.

DIRECTORY ADVERTISING

These are text-only listings in the community directories for Lodging, Food & Drink, Events, RV/Camping, Shopping & Services, Art & Galleries or Outdoor Recreation & Adventure.

OPTIONS	RATE
1st Listing	\$100
2nd Listing (or more)	\$75

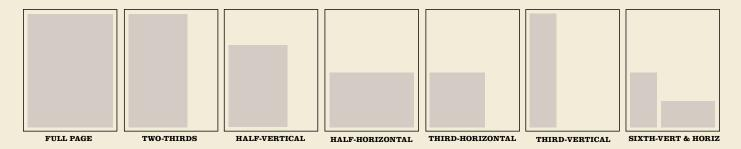
LISTING OPTIONS

Enhance your business listing with a number on the community map, photo and/or logo.

TIPGRADE	OPTIONS*	RATE

 $\begin{array}{ll} \text{Number on map (if applicable)} & \$100 \ (+ \ \text{cost of listing}) \\ \text{Full-Color Logo or Photo**} & \$100 \ (+ \ \text{cost of listing}) \end{array}$

^{**} The logo and/or photo appear next to the text listing.



Printing Details

Magazine is printed from digital files direct to plate and printed via web offset, 150-line screen, usually perfect binding. Trim size is 8.375° x 10.875° .

Payment Details

In addition to checks and money orders, we also accept VISA, MC, AMEX and Discover.

Ad Specs & Requirements

300 DPI, CMYK or Grayscale Files TIF, PDF or JPG

FULL PAGE ADS

NOTICE: \$25/hr format correction/ad redesign charges will apply to ads that do not meet the above specs. \$35/hr for ad-build services.

Delivery of Ad Materials

Via E-mail

- stewart@ramsermedia.com
- If ad file is larger than 5MB, contact stewart@ramsermedia.com for FTP info

PAGE 7

^{*} Combine the upgrade options: A first listing is \$100 (or included with the purchase of a display ad) and each additional feature (number on map, full-color logo or photo) is \$100 each.